

- or berth before proceeding
- The speed limit upstream of Cloch Point is 12 knots, and 5 knots at notice is required. paid to the effect of your wash – see Clydeport Notices to Mariners. (17 knots).
- Vessels under sail between Greenock Ocean Terminal (Buoy No 1) Channels to give way to large vessels
- Vessels under way E of Bowling must proceed under power only.
- The pontoon berth at Queens Quay, Clydebank can be used by visiting craft. Contact Clydebank Re-built: 0141 951 3420
- Navigation of the River Cart should only be undertaken in daylight.
- Craft within or passing Rothesay Dock, where there is a fuel berth, points. must extinguish all naked lights
- embarkation point, and the take-off and landing area at Shieldhall

 Sub-surface hazards exist upstream of Albert Bridge (W side). commander will ensure that the area is clear of surface craft before levels may not be achieved. landing or taking off, and will, when on the surface, be governed by the International Rules for the Prevention of Collision at Sea.
- Science Centre you must know your air draught, and also determine passage through the Weir by phoning this number at any time. Advance the overhead bridge clearances for the tide level at the time of passage, notice is advisable tide at the tide board at Yorkhill Quay, which gives the height of the tide above chart datum. Tide boards en route can also be consulted (see diagrams above).

Bells Bridge is operated by Silvers Marine; 01436- 831222. At least 2 hours

locations marked by 'Dead Slow' notice boards. Due regard must be Note: The bridges cannot be opened in wind speeds of more than 20 mph

 Berthing at Glasgow, For Kelvin Harbour berths call 0141 357 3699; Crowne and Bowling are not relieved of their obligation under Rules for Narrow Plaza berths can be booked by calling the SECC on 0141 275 6270. The pontoon facility at Pacific Quay and the Broomielaw pontoon are operated by Glasgow City Council (GCC).

Information on GCC facilities can be obtained by phoning 0141 287 9028 (0800 - 1700), or 0141 276 1585 (1700 - 0800).

Information is also available on the website www.riverclydeusers.info Information from Renfrewshire Council: 0141 842 5743 (office hours). • All vessels should maintain a continuous listening watch on VHF Channels • The pontoon berth at Braehead is not currently available for berthing. 16 and 12 (Clydeport Estuary Radio), and observe the mandatory reporting

• Seaplane operations take place between Princes Dock, the passenger NAVIGATION UPSTREAM OF GLASGOW WEIR

- Riverside Quay, near King George V dock. The aircraft may also land

 Vessels can only transit Glasgow Weir when high tide levels reach and abeam Yorkhill Quay in the vicinity of the Tall Ship Glenlee. The aircraft exceed the impounded upstream level of 4.17m above chart datum. Predicted
 - Berthing upstream of the Weir is very limited.
- For safety reasons the Weir should if possible be traversed in daylight. • If you are proceeding upstream of the opening bridges at Glasgow • The Weir access phone number is 0141 276 1585. Vessels can arrange
- by calculation in advance, and on arrival by checking the height of the There is no published guidance, nor is there any information on the GCC
 - The Council takes no responsibility if river water levels or conditions make passage through the Weir impossible. Users navigate at their own risk.



TIDES

TIDAL INFORMATION GREENOCK Tidal Range (Springs) 3.1m Tidal Range (Neaps) 1.8m Time Difference 00 mins

CAUTION: THE DIAGRAMS IN THIS

LEAFLET ARE FOR GUIDANCE ONLY,

MAY NOT BE ACCURATE IN DISTANCE

OR DIRECTION, AND SHOULD NOT BE

USED FOR NAVIGATION.

PWC / JETSKIS

public services.

Prohibited upstream of Erskine

Bridge unless participating in an

GLASGOW

4.0m

2.2m

32 mins

RYA approved course or by









Forth & Clyde Canal

SCOTSTOUN

GOVAN

PARTICK

THE ROYAL NAVY - WARSHIPS

A number of different types of warships including submarines use the Gareloch, Loch Long and the Firth of Clyde Channel. The ships vary from small mine hunters to large submarines and warships. Larger vessels will remain within the Narrow Channel, where Rule 9 applies.

Warships should not be approached closer than 250 metres, as they may be on exercise and may make unexpected and large alterations in course or speed.

SUBMARINES

Submarines operate on the Clyde all year round.

Whilst moving through the Clyde, they will be on the surface. Submarines are not especially manoeuverable on the surface and will follow the channels.

They may be escorted by security vessels, especially police launches and inflatables. Other vessels should observe Rule 9, giving these vessels a wide berth. Police vessels will intercept vessels which come too close, particularly if they are likely to embarrass the safe navigation of the vessel.

Both the police vessels and the submarine will monitor VHF Channels 16 and 12 whilst in the Clydeport area.

Because of the submarines' low freeboard, they are often difficult to see even in daytime, they also have a low radar signature so it is prudent to keep a good look out and to monitor VHF.

Submarines travelling to or from Faslane will require the Gareloch to be closed to other traffic which is signalled using the Port Closure Flags at Faslane, Rhu Hard, Green Isle and Navy Buildings.

At night, the submarine will display an amber flashing light to assist with detection. It is important to bear in mind that the navigation lights are mostly housed on the fin, giving the submarine the appearance of being much smaller than it is. The diagram below shows the arrangement:



A large number of warships of all NATO nations and classes can be seen on the Clyde in the spring and autumn as well as occasionally throughout the

These vessels will use the navigation channels to transit through the Clyde, observing the Rule of the Road as any other power driven vessel. The vessels will also monitor VHF channels 16 and 12. The vessels pose no hazard and can be easily seen

Larger vessels approaching Faslane will require the Gareloch to be closed to other traffic which is signalled using the Port Closure Flags at Faslane, Rhu Hard, Green Isle and Navy Buildings

Vessels should observe normal Rule of the Road and not approach warships for a 'closer look', in case this impedes the safe passage of the vessel.

MINE HUNTERS

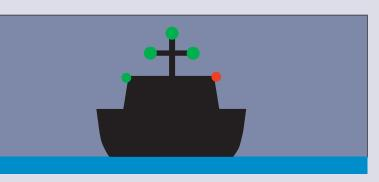
LASGOW

A number of small warships used for mine countermeasures are also deployed from Faslane. These vessels may be found anywhere around the Clyde and may not stick to the navigational channels whilst engaged in mine hunting.

Whilst engaged in mine hunting, these vessels will display three all round green lights or three balls. One of these lights or shapes shall be exhibited near the foremast head and one at each end of the fore vard (see below)

These vessels are restricted in their ability to manoeuvre whilst these lights and shapes are exhibited.

It is dangerous for another vessel to approach within 1,000 metres.









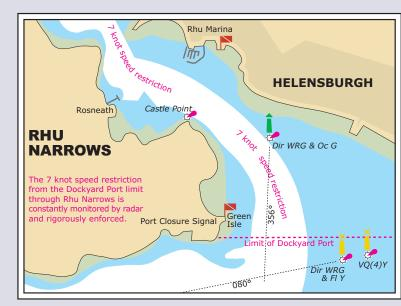








THE ROYAL NAVY THE QUEEN'S HARBOUR REGULATIONS



Craft entering the Gareloch or Loch Long at any time, or if in doubt, should contact the OHM Duty Controller on VHF Channel 73 or 01436 674321 Extension 3555 (office hours); Extension 4005 (out of hours). Oueen's Harbour information is available at:

Note: PWCs and windsurfers etc are prohibited within Queen's Harbour

RHU NARROWS

When Rhu Narrows are closed for the transit of large naval craft, the following signals are shown:





Faslane; Rhu Hard; DG Range Building adjacent to Green Isle; Navy Buildings at Greenock; aboard tugs and patrol craft in the vicinity.

FASLANE & COULPORT RESTRICTED AREAS

No vessel is permitted in the areas shown on Admiralty Charts when the following signals are displayed at the area and on tugs or patrol craft





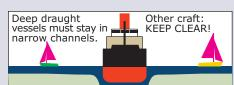
Coulport Restricted Area lies on the east side of Loch Long, but extends almost to the western shore. Craft in transit should keep to the western shore at all times. MOD Police launches are in attendance.

Note that there is a safety zone around all warships, including submarines, and escort vessels, at anchor or under way in the Firth of Clyde. These vessels should be given a wide berth of at least 250 metres.

Full information is given on the relevant charts.

The closure of Loch Goil, whilst trials are in progress, is signalled by the display of large red flags at Douglas Pier and Carrick Castle Pier. When these flags are flying, mariners wishing to operate within Loch Goil are requested to contact 01301 702011, or call Range Control on VHF Ch 69: "Golf Xray Alpha".

The Loch Fyne Range is situated on the eastern side of the Loch between Strachur and St Catherine's Point. If the range is in use keep to the western shore.





SAFETY: OTHER CRAFT

KYLES OF BUTE

treat this whole area as a "LOW WASH

treated as a "NO WASH ZONE".

HM Coastguard or the Police.

• BOTH channels between Rhubodach and

• In the interests of safety, boatowners

should report details of instances of excessive

speed causing hazardous wash to Clydeport,

• Small craft must keep clear of the buoyed

channel when large passenger vessels are

approaching and transiting the Burnt Islands

NO WASH

LOW WASH

GENERAL SAFETY

• Advice on any aspect of navigational safety

Clydeport Operations (H24) on **01475 726221**

• In case of an emergency immediately contact

• Leisure diving: All craft should keep a lookout

in order to avoid dive support craft, which fly

• Coastguard (MCA) broadcasts are every 3

hours (starting 0210), and issued on Navtex

2010, and also at www.ahm.mod.uk/clvde

• A seaplane operates from Rhu Marina and

from the River Clyde at Govan. It will keep

clear of vessels in the vicinity. See over, and

Major developments and constructions are

temporary restrictions that may be in force.

Clydeport Estuary Control, unlit yachts after

on www.clvdeport.co.uk All Mariners should

ensure they are familiar with these Notices.

• Any vessel navigating in the Firth of Clyde

should hold the appropriate publications to

enable them to do so in a safe manner.

sunset, seasonally laid racing marks, and

 Yacht club officials responsible for races should consult the protocol in the Clyde Yacht

Clubs' Association website (www.cyca-

encroachment into shipping channels. • Clydeport Notices to Mariners are published

online.org.uk) This includes liaison with

under way throughout the river area. All

mariners are to be vigilant and observe

Subfacts are included at 0810, 1410, and

in the Firth of Clyde can be obtained from

or tower.estuary@clydeport.co.uk or

www.clydeport.co.uk, or VHF Ch 12.

HM Coastguard on VHF Ch 16.

Clydenort Notices to Mariners.

Int. Code Flag 'A'.

Vessels, particularly power craft under way in the Kyles of Bute and Loch Riddon, or when passing any location being used by moored or anchored craft, should observe the following guidelines:

 Your wash affects other vessels long after you have passed the location, so you may be unaware of the problems you are causing Wash can cause damage, injury, or worse. Keep a lookout for moored craft with a dinghy astern (indicating people on board), craft anchored or rafted together, children in sailing or rubber dinghies, people swimming or launching a boat from the shore, or ferrying people or stores to or from the shore.

• It is essential to slow to your NO WASH

THE ENVIRONMENT

SPEED in these circumstances.

We all enjoy the Clyde's superb environment, so please do your bit to keep it that way.

- Fuel: be sure to avoid spilling • **Toilets**: use shore facilites if available
- Litter: use marina facilities and recycle • Non Native Species: learn about this threat to our marine environment

You can get all the information you need to be an environment friendly sailor at: www.thegreenblue.org.uk



LARGS

THIS DIAGRAM IS FOR GUIDANCE ONLY - Do not use for navigation **LARGS &** HUNTERSTON CHANNEL HAVEN **CUMBRAE** FAIRLIE **MILLPORT** JUNTERSTON I craft should no THIS DIAGRAM IS FOR GUIDANCE ONLY

GARE RESTRICTED AREAS LOCH Oueen's Harbour & Dockvard Port DUNBARTONSHIRE Loch Long: Restricted areas at Coulport LOCH Glenmallan and Finnart. Gareloch: Protected area. LONG HELENSBURGH KILCREGGAN HOLY LOCH THIS DIAGRAM IS FOR GUIDANCE ONLY & BUTE Do not use for navigation **1AMFS** WATT DUNOON GOUROCK LOCH STRIVEN GREENOCK SHIP ANCHORAGE AREA **INVERKIP** GENERAL REGULATIONS AND RECOMMENDATIONS Caution: Large Vessels may be in long term layup in Loch Striven. • Clydeport's jurisdiction covers the River Clyde and entire Firth of Clyde north of Brodick and Loch Ranza, with the exception of the Their anchor positions are marked Queen's Harbour, and the River Clyde upstream of Albert Bridge. See by buoys. charts for exact boundaries. • International Regulations for the Prevention of Collisions at Sea (ColRegs) apply throughout the Firth of Clyde. Rules 9 (Narrow Channels) and 10 (Traffic Separation Schemes) are particularly • Craft taking part in or organising racing or other events must comply with the Collision Regulations at all times. PORT • Rule 9. Narrow Channels (summary): A) keep to starboard side of BANNATYNE a channel or fairway, and B) a sailing vessel, or one less than 20m, or a vessel engaged in fishing, shall not impede a vessel which must use the channel or fairway. • Rule 10. Traffic separation schemes (summary): a sailing vessel, or one less than 20m, or a vessel engaged in fishing, shall not impede a vessel following a traffic lane. • Wash. Skippers of fast or heavy displacement craft should be aware of the wash they are creating, which can be a danger to other water ROTHESAY users. Please regard restricted waters (such as the Kyles of Bute). and all areas adjacent to moored or anchored craft as NO WASH • Personal Water Craft (PWCs / Jet Skis) and all other fast craft must conform to the Merchant Shipping (Distress Signals & Prevention of Collision) regulations with particular regard to Rules 6 (Safe speed) & 8 (Action to avoid collision). They must always proceed at a safe speed and be fully aware of wash generated and its effect on other craft. Owners are encouraged to attend appropriate RYA courses and join local clubs. PWCs are prohibited upsteam of the Erskine Bridge unless participating in a RYA approved course or by public services. • Keep well clear of commercial vessels, including ferries, when close to piers and jetties. See Clydeport Notice to Mariners. It is an offence to moor to Navigation Buoys. • Ensure that your vessel is exhibiting the appropriate lights and MILLPORT • Waste Management. All rubbish must be disposed of responsibly using the facilities provided at harbours and marinas. • Loch Striven. Anchored ships – see note above. • Always keep a sharp lookout for fishermen's buoys. HUNTERSTON Ship anchorage Narrow channel Pilot Boarding Point **ARDROSSAN - Port Entry Signals** ROTHESAY - Port Entry Signals (New) Harbour Marina Harbour Harbour Harbour Harbour closed to all open, Marina Control: open, traffic Marina Harbour Ch12 16 movements closed closed **ARDROSSAN** These signals apply to all craft entering and exiting the Marina gate may be closed in severe weather. Clyde Marina Ch80 M. Hrbr Control Ch12 14 16

inner, SE, basin, including the marina berths.



CLYDE LEISURE NAVIGATION GUIDE



ď	CONTACTS					
t		VHF Channel	Telephone		Ardrossan, Clyde Marina	01294 607077
					Bowling Marina	01389 877969
	EMERGENCIES	16	999 / 112		Fairlie Quay	01475 568287
					Holy Loch Marina	01369 701800
	Clydeport Estuary Radio	12	01475 72622	1	James Watt Dock Marina	01475 729838
	HM Coastguard (Greenock MRCC)	16 / 67	01475 72998	8	Kip Marina	01475 521485
	Queen's Harbour Master (RN Faslane)	73	01436 67432	1 ext 3555 / 4005	Largs Yacht Haven	01475 675333
	British Waterways (Bowling Basin)	16 / 74	01389 87796	9 (See Clydeport NtoM)	Port Bannatyne Marina:	01700 503116
	Kelvin Harbour Berthing	_	0141 357 36	99 (office hours)	Rhu Marina	01436 820238
	River Clyde Boatyard (Rothesay Dock)	_	0141 941 33	56	Rothesay Marina	01700 500630

01700 500630

March 2012